

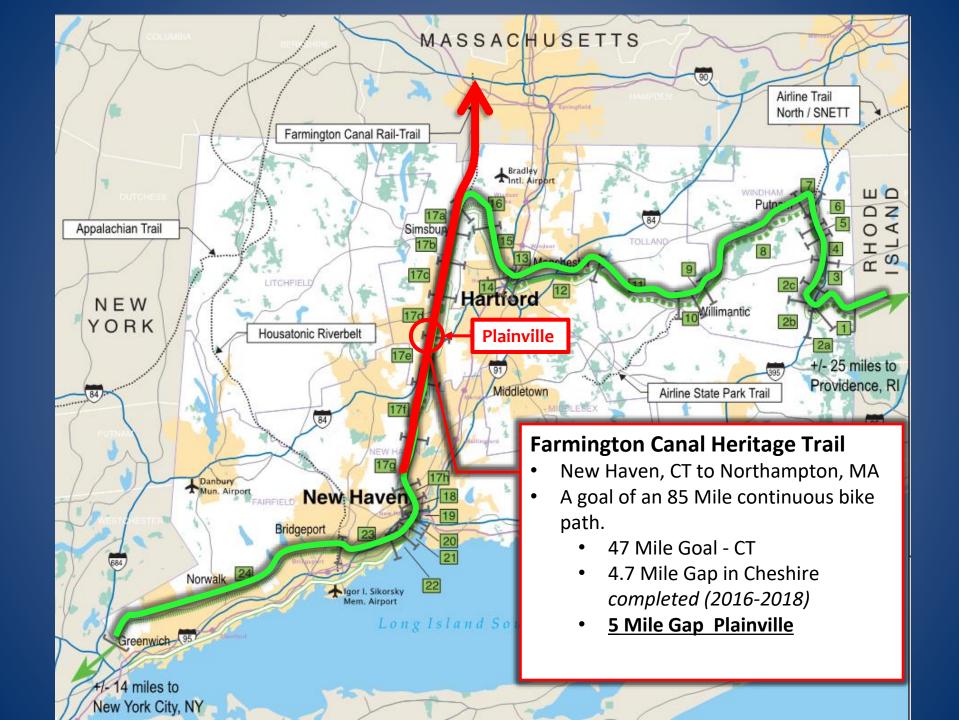
PLAINVILLE TOWN COUNCIL



SCOTT BUSHEE, P.E.
VITALIJ STAROVEROV, P.E.
AHMED KADHIM



Greenway




















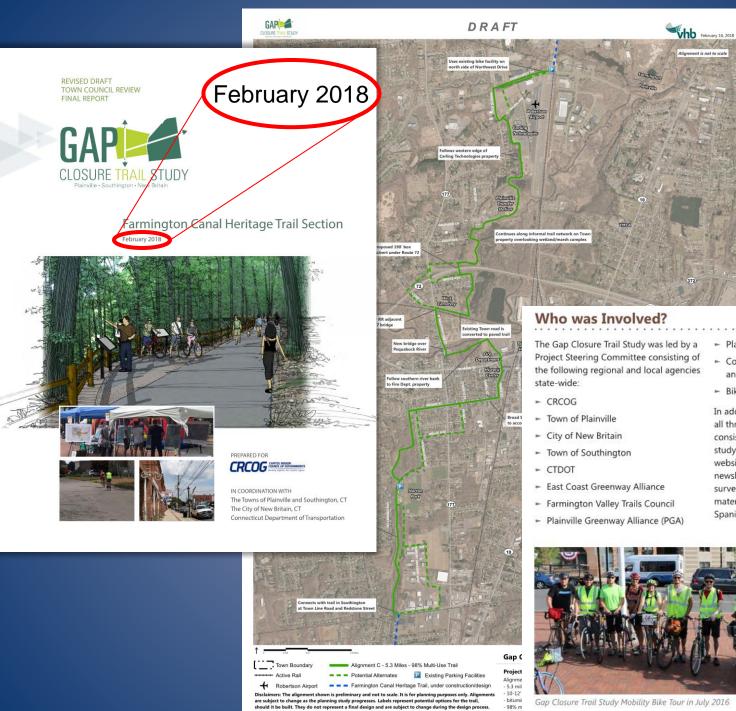












Gap Closure Trail Study Mobility Bike Tour in July 2016

Plainville-Southington Health District

and Environmental Protection (DEEP)

Connecticut Department of Energy

In addition, community members from

all three communities and beyond were

consistently involved throughout the study via accessible public workshops,

newsletters and press releases, online

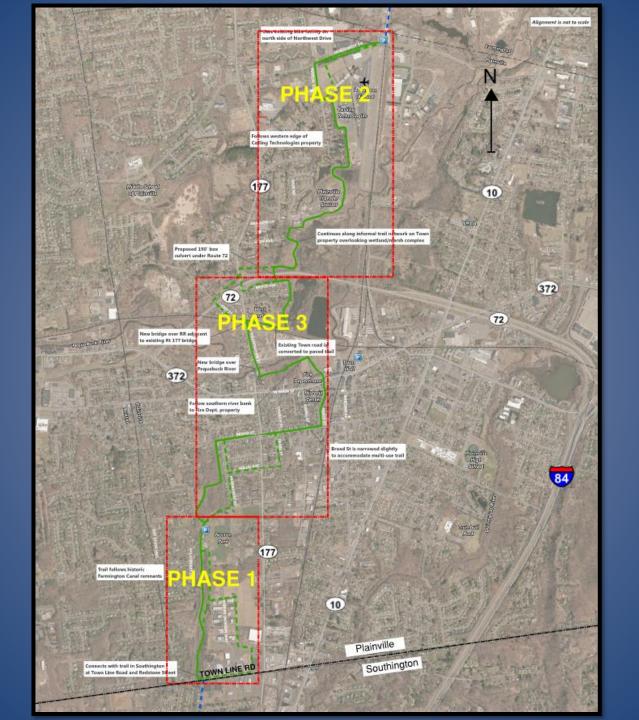
surveys, and other events. Outreach

materials were also provided in both

website updates, email blasts,

■ Bike New Britain

Spanish and Polish.



PHASE 1 – CONSTRUCTION DATE: Spring, 2022



STAKE HOLDER COORDINATION MEETINGS

- January 8, 2019 History Review Plainville Greenway Alliance (PGA), VHB, CRCOG CTDOT Headquarters
- January 31, 2019 First Town Coordination Meeting Town Officials, Capitol Region Council of Governments (CRCOG) Town Hall
- February 20, 2019 Connecticut Motor Cars and Coaches Property Owner / Town Manager and Planner 90 Town Line Road
- March 25, 2019 Plainville Landfill Capping Project DEEP, Town Officials, CRCOG, Tighe & Bond Town Hall
- May 9, 2019 Perron Road Neighborhood Concerns Roberta Lauria CTDOT Headquarters

STAKE HOLDER COORDINATION MEETINGS

- May 15, 2019 Carling Technologies VHB, Town Manager 60 Johnson Ave.
- June 13, 2019 Phoenix Soil LLC,
 Town Manager and Planner
 58 N. Washington St.
- June 18, 2019 Neighborhood Concerns Pierce St. Old Mill Condominium Assn. Plainville Public Library
- June 18, 2019 East Coast Greenway (Tri-State Coordinator)

 Plainville Greenway Alliance (PGA)

 CTDOT Headquarters
- June 18, 2019 Connecticut Motor Cars and Coaches 90 Town Line Road

Pierce St. Old Mill Condominium Association June 18 - Library

Concerns

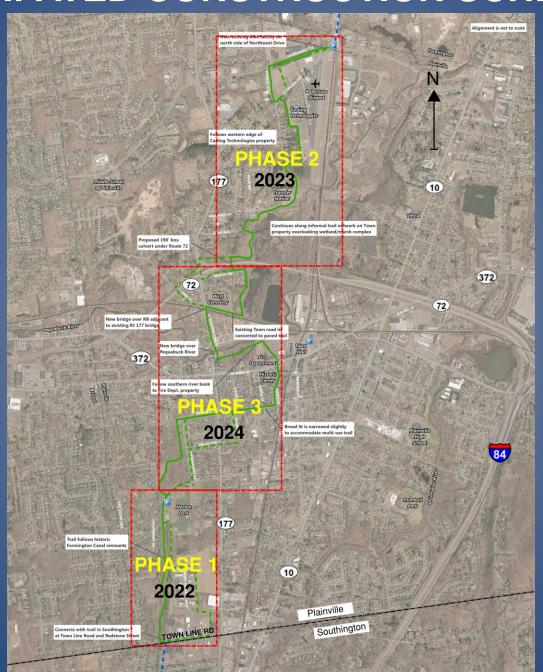
- Traffic concerns due to new Funeral Home.
- Concerns from residents regarding lack of involvement in design process.
- Safety and security at Condo.
- Access from Condo. driveway due to trail traffic.
- Trash, graffiti.
- Safety at the intersection of RT 372 and Pierce Street.

Pierce St. Old Mill Condominium Association June 18 - Library

Design Team Comments

- Project will be constructed in three phases.
- Design Team emphasized on designing the trail within the corridor presented in Alignment C.
- Design still at concept level.
- One-way possibility on Pierce Street.
- Possibilities of having the Trail on either side of Pierce Street.
- Design Team welcomed ideas involving trail design on Pierce St. or other alternatives.
- Design Team to return and share design concepts and drawings in about a year.

ANTICIPATED CONSTRUCTION SCHEDULE



NEXT STEPS

PHASE I	PHASE II	PHASE III
 Complete survey Meetings with regulatory agencies Field walks with environmental officials Historic coordination Confirm trail alignment Soil borings Preliminary design Public information Permits ROW Final Design 	 Survey Environmental constraints Alignment further investigation Challenging areas Review tunnel under RT 72 	 Further investigations Field walks Study bridge across Pequabuck River Review flood plain Meeting stake holders Challenging areas Pierce St. Broad St.

